

# Sorell Council - Maintained Roads

Index

Base data from theLIST,  $\textcircled{}{}^{\odot}$  State of Tasmania Road data  $\textcircled{}{}^{\odot}$  Sorell Council

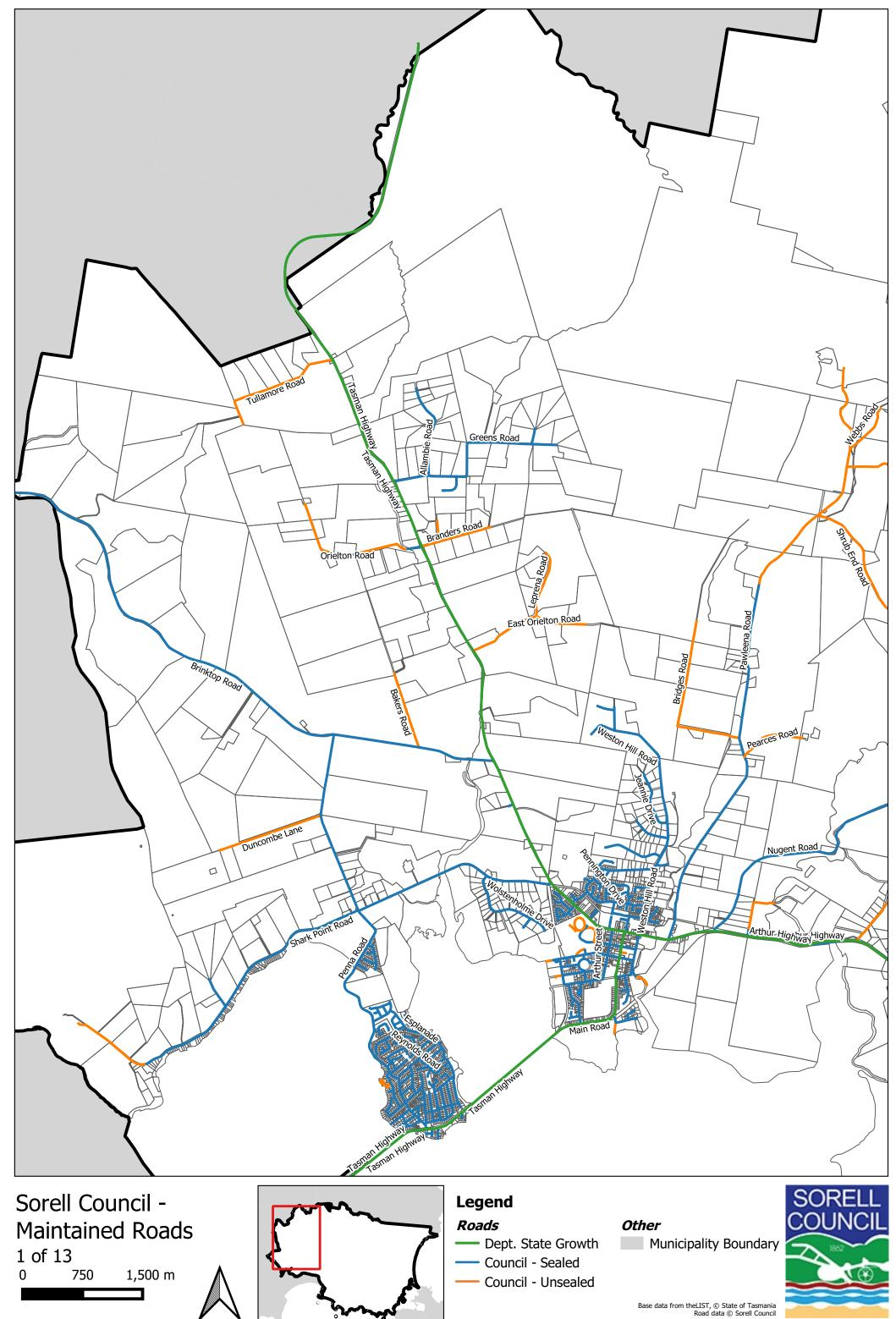
Legend

*Major Roads* Municipality Boundary

0 2.5 5 km

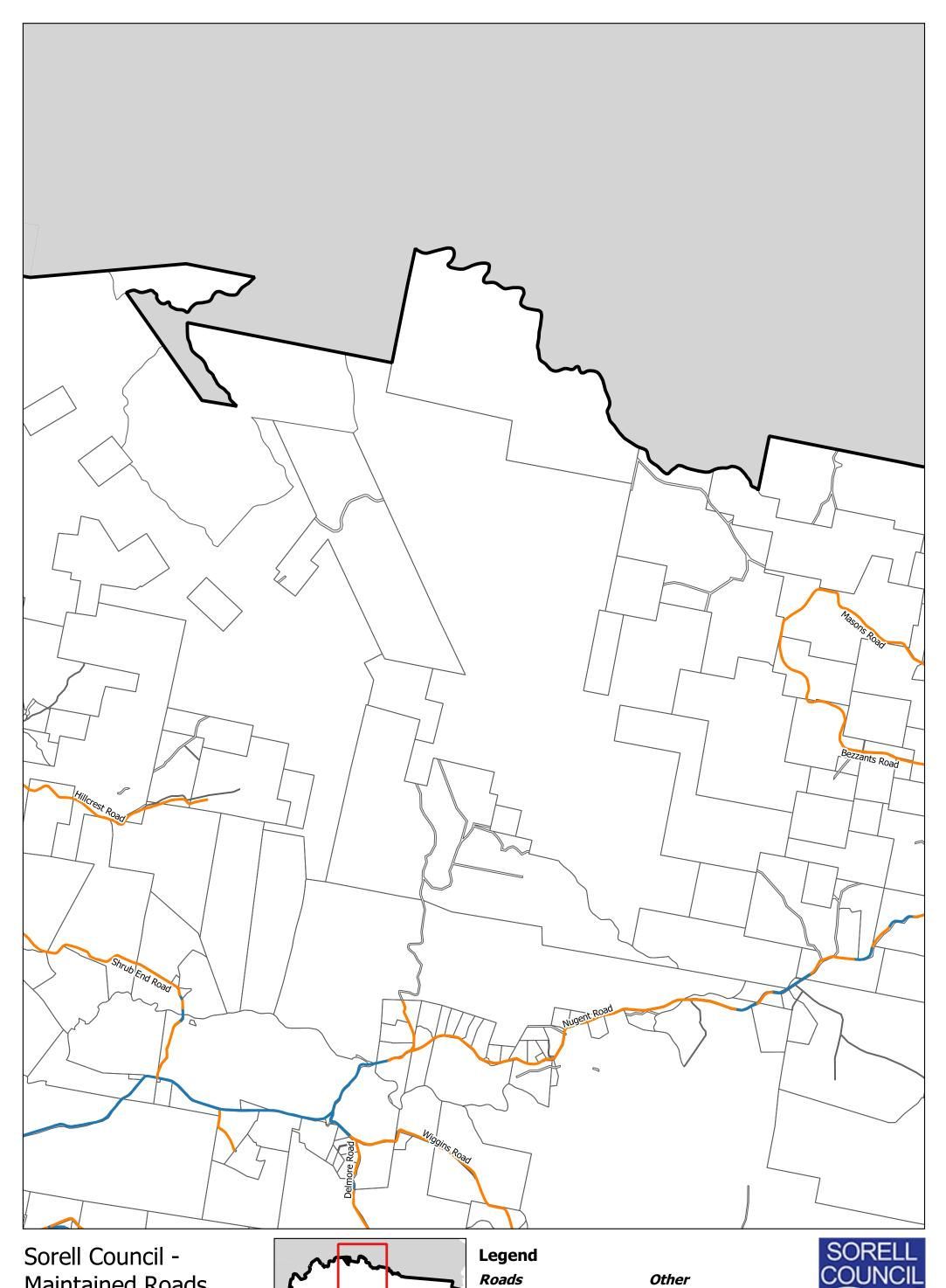




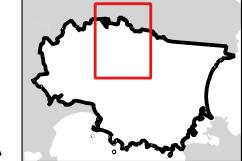








Sorell Council -Maintained Roads 2 of 13 1,500 m 0 750



## Legend

Roads

# ---- Dept. State Growth

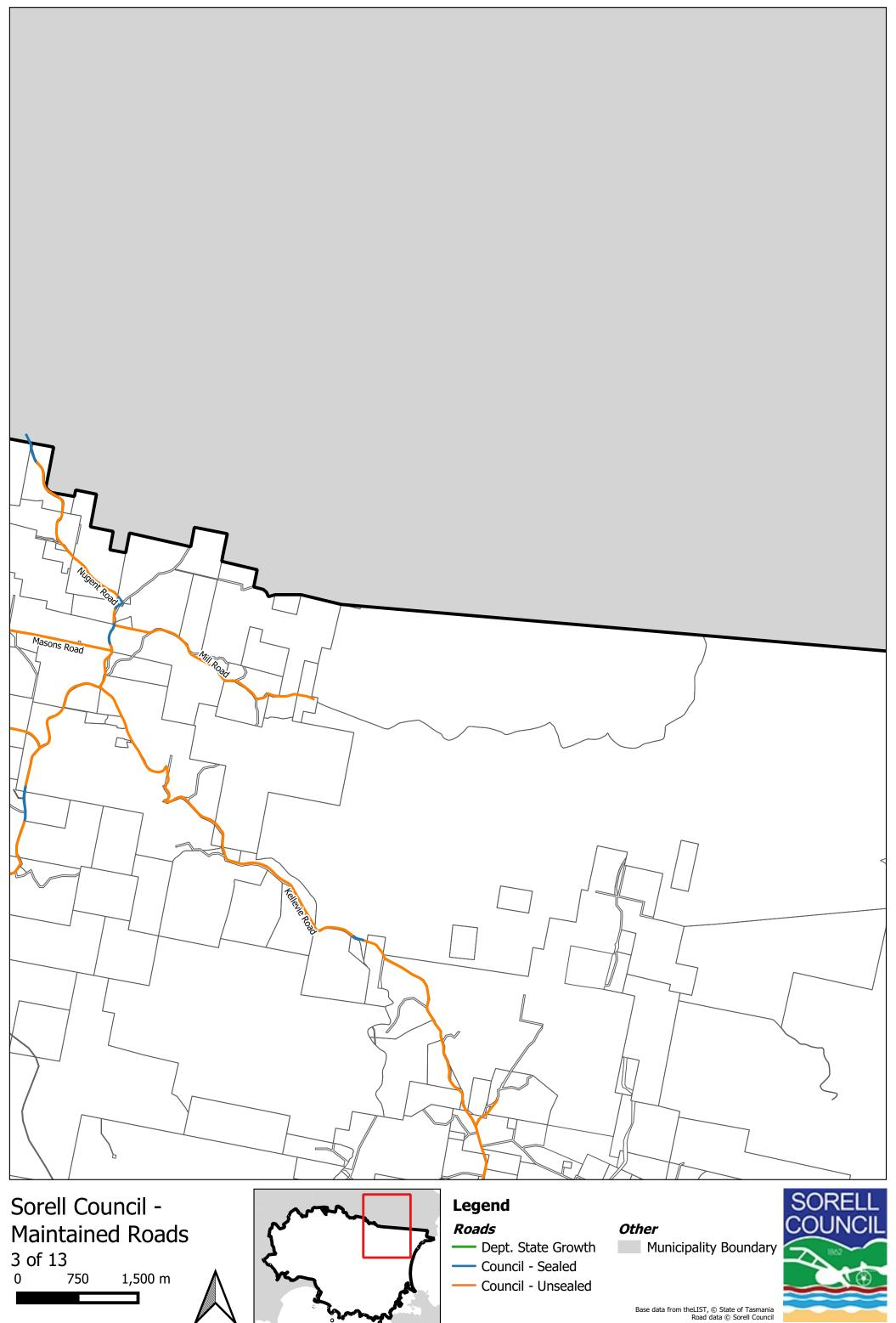
- Council - Sealed

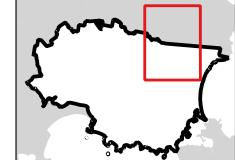
- Council - Unsealed

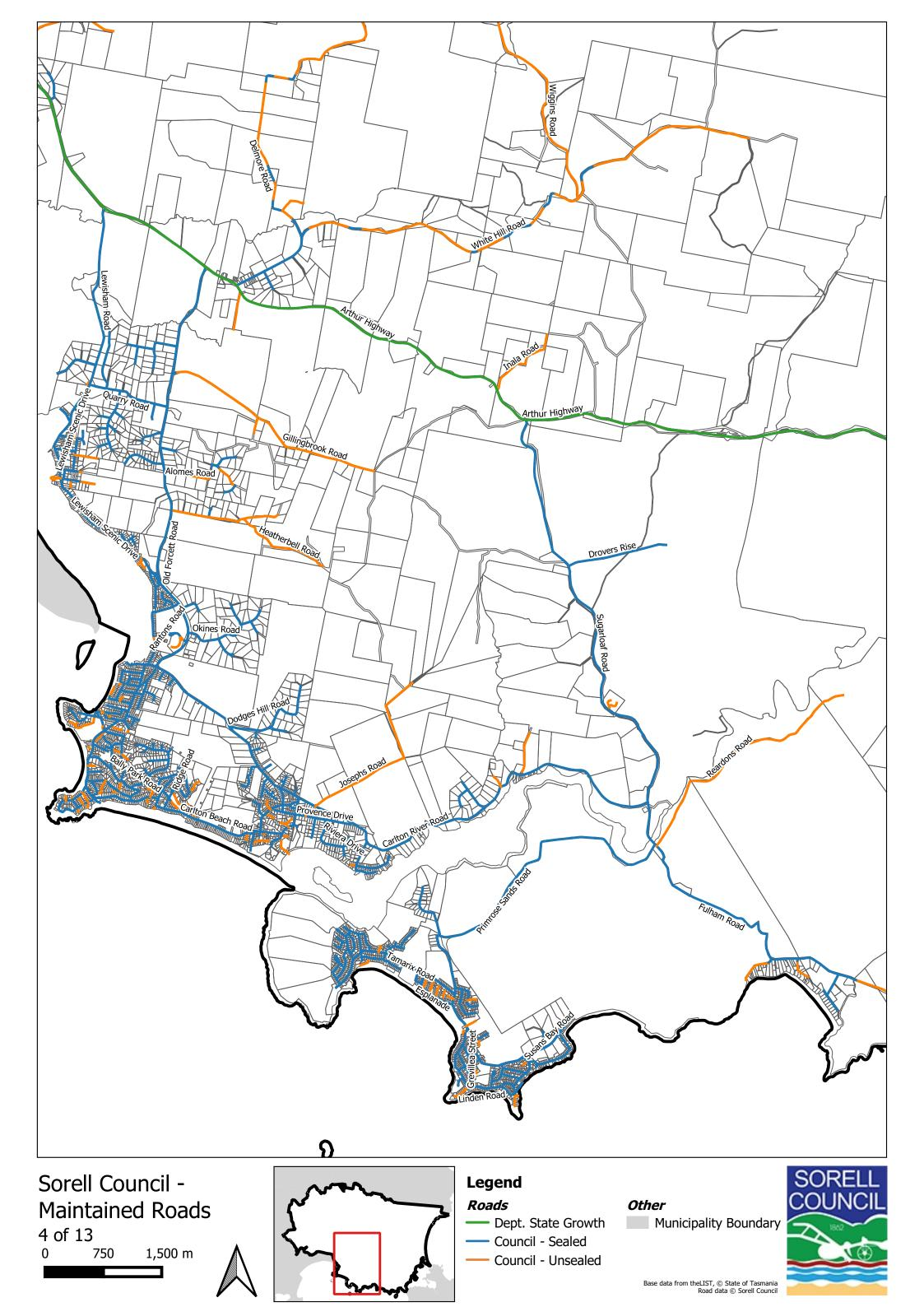
### Other

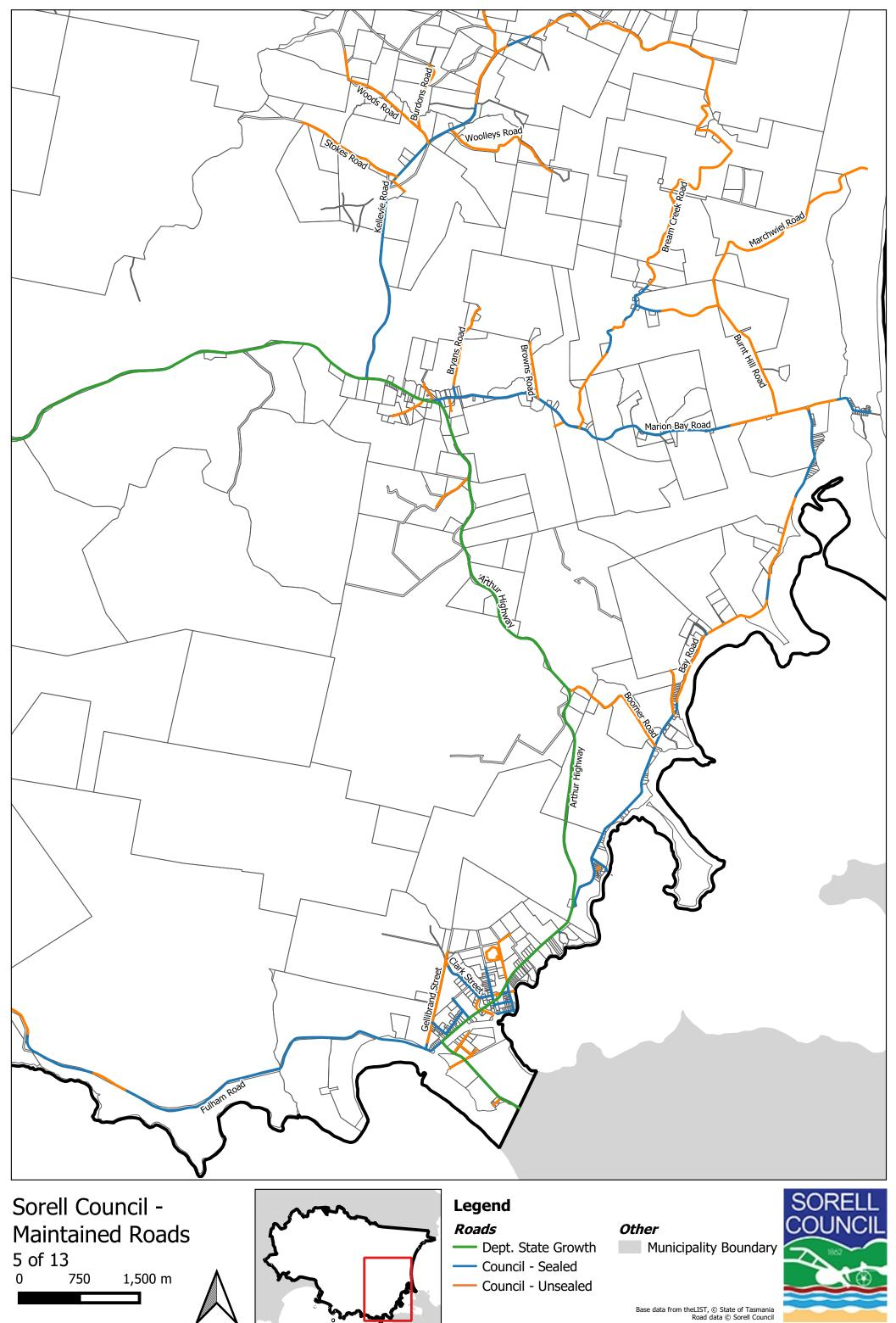
Municipality Boundary

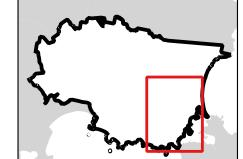


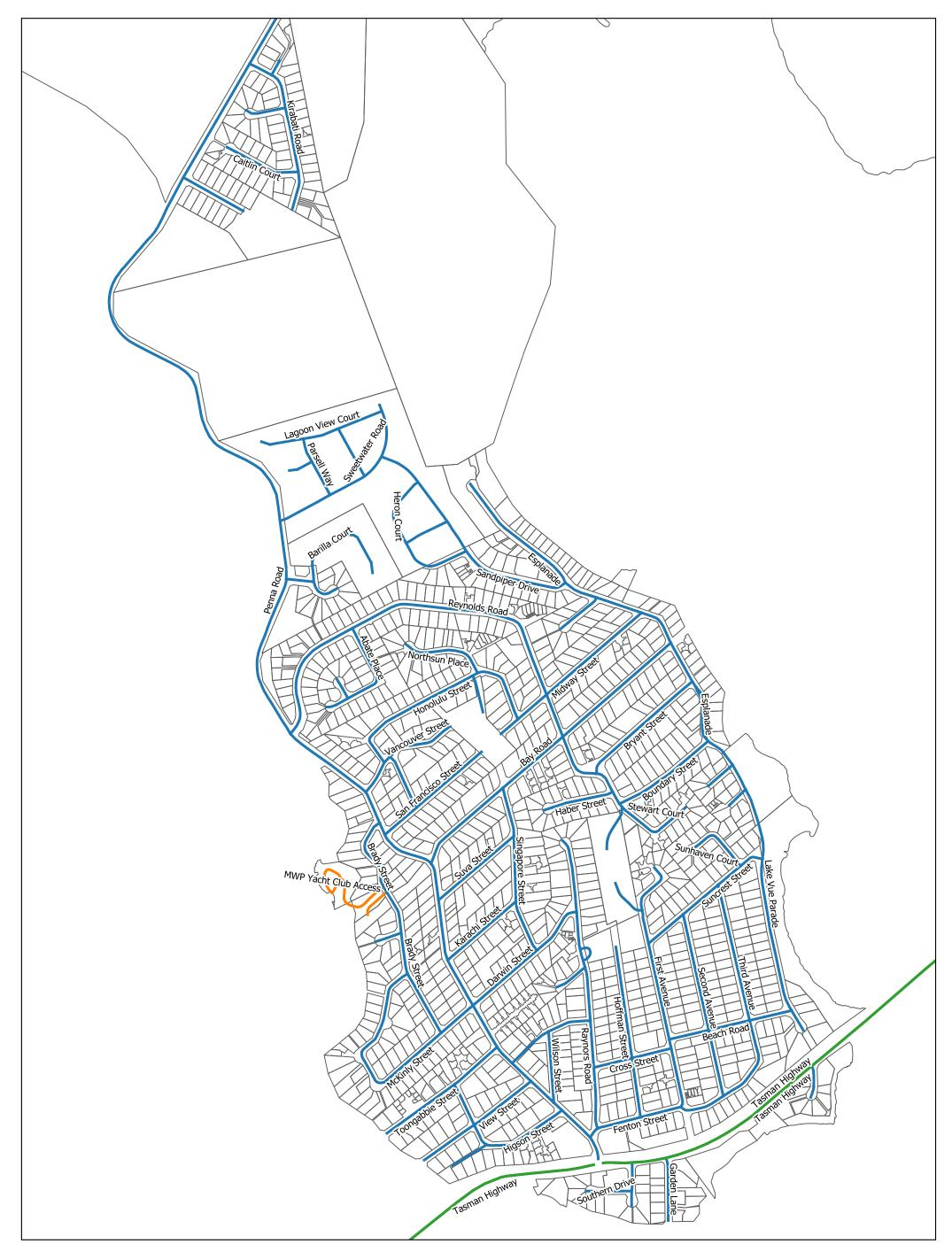












Sorell Council -Maintained Roads 6 of 13 - Midway Point

150

0



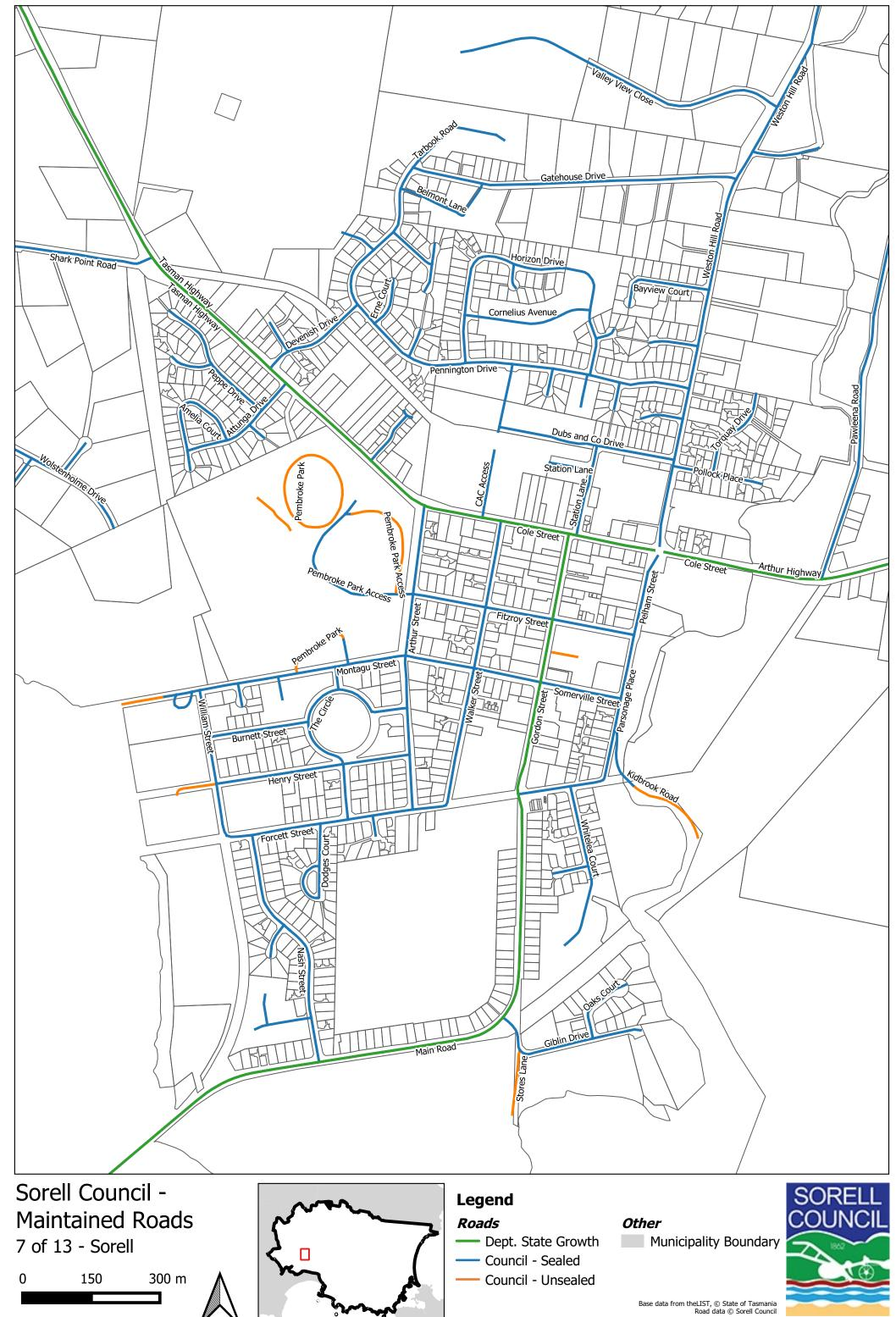
# Legend Roads - Dept. State Growth - Council - Sealed

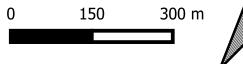
Other

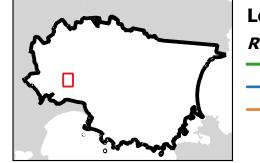
Municipality Boundary

- Council - Unsealed



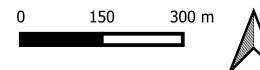


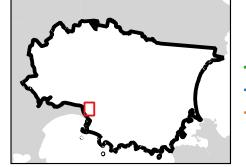






Sorell Council -Maintained Roads 8 of 13 - Lewisham





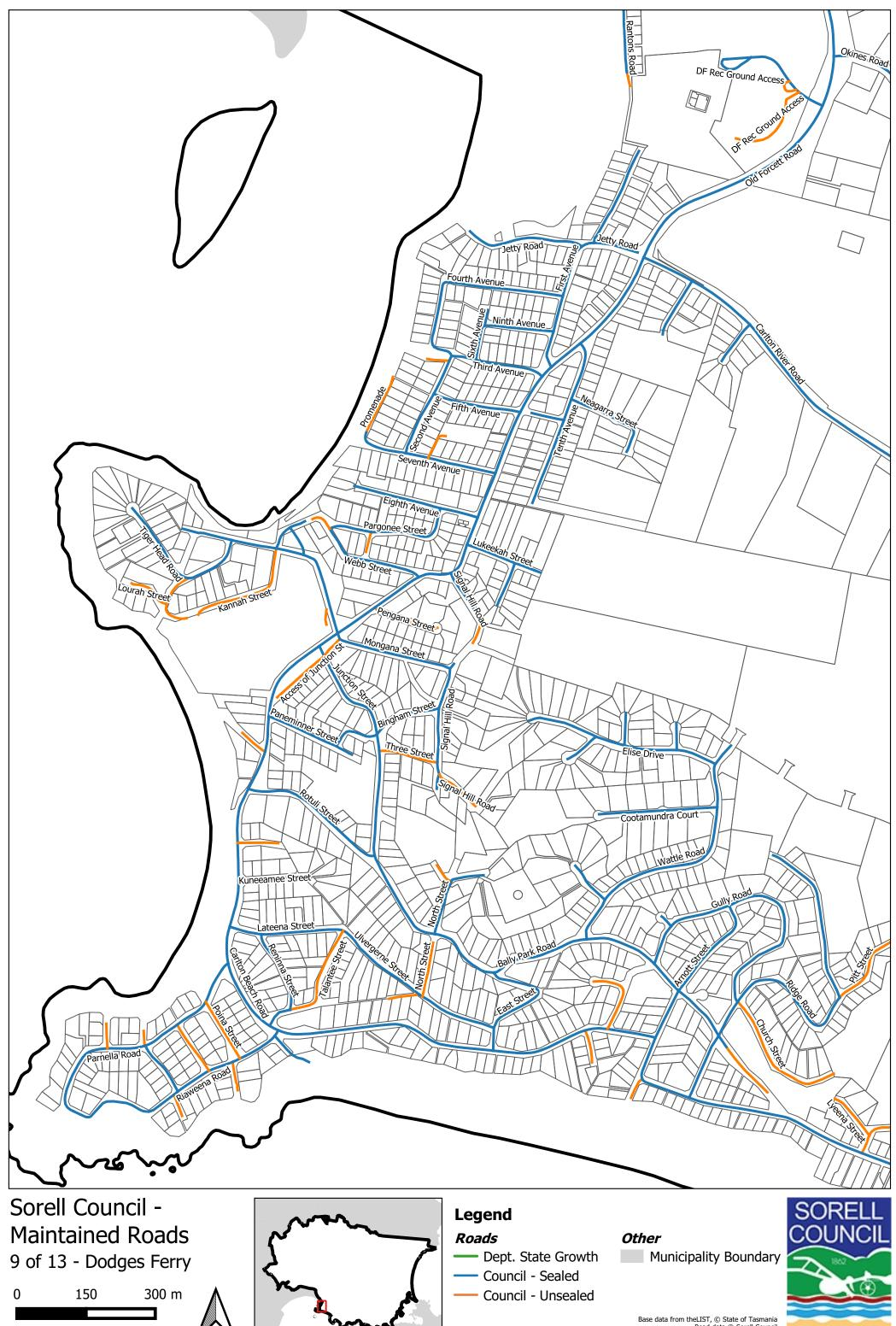
### Legend Roads Dept. State Growth

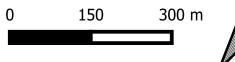
Council - Sealed
Council - Unsealed

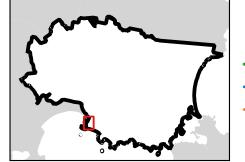
### Other

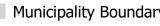
Municipality Boundary

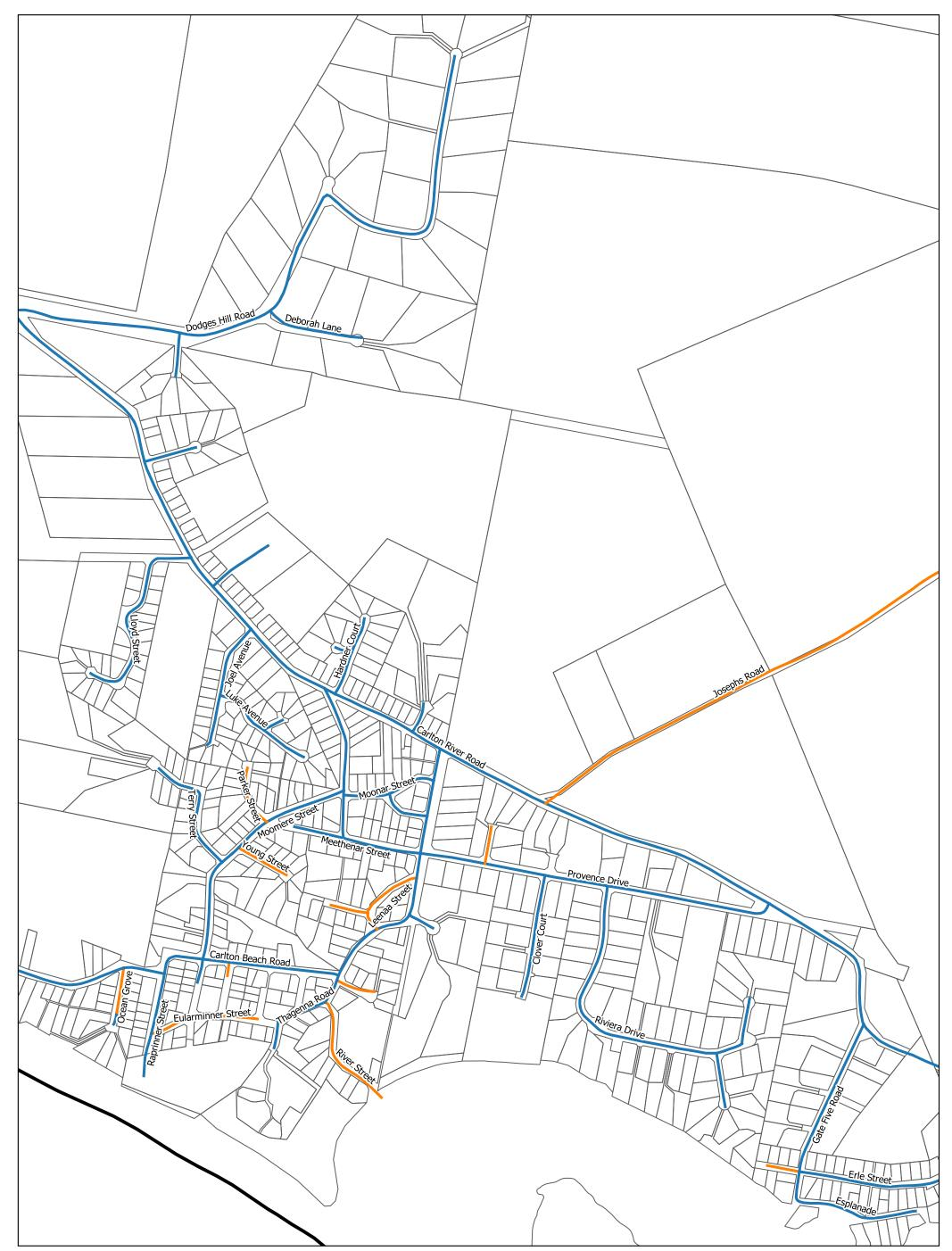






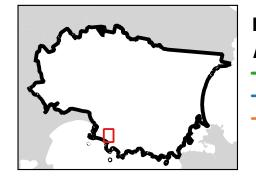






Sorell Council -Maintained Roads 10 of 13 - Carlton





### Legend Roads — Dept. State Growth

- Council Sealed
- Council Unsealed

### Other

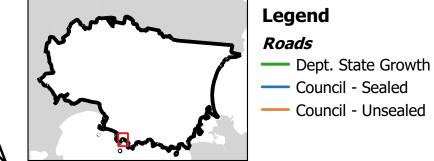
Municipality Boundary





Sorell Council -Maintained Roads 11 of 13 - Primrose Sands

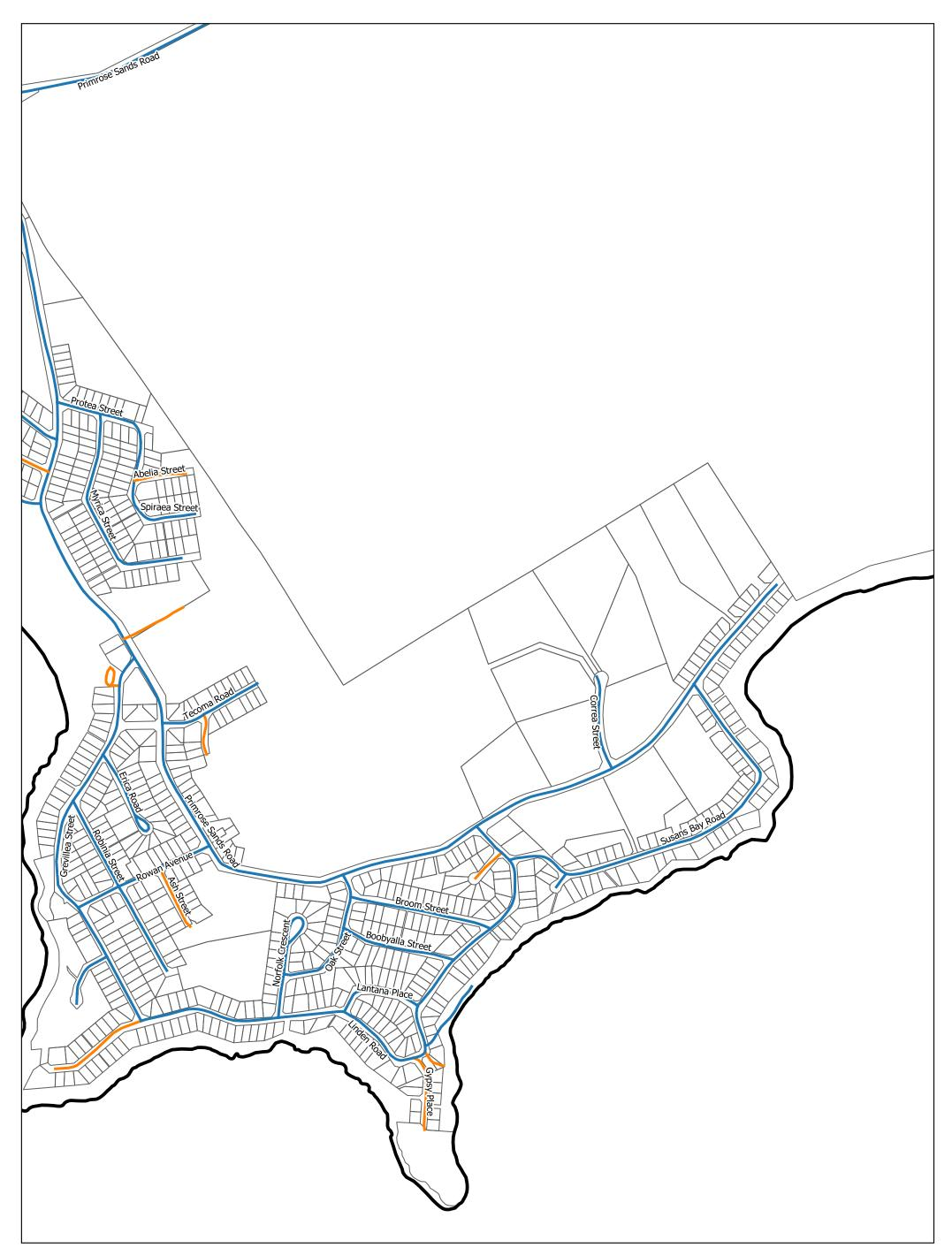




Other

Municipality Boundary



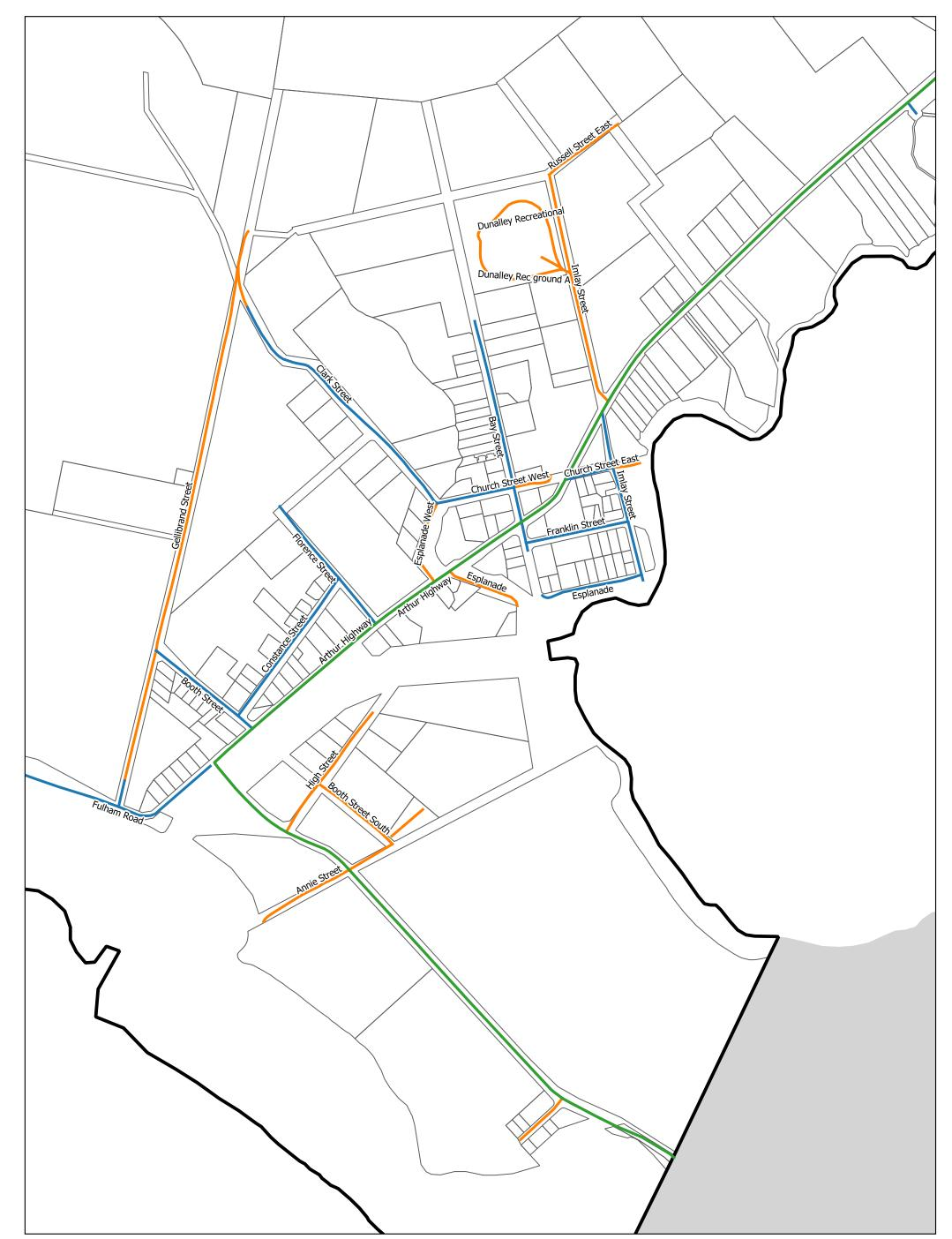


Sorell Council -Maintained Roads 12 of 13 - Primrose Sands



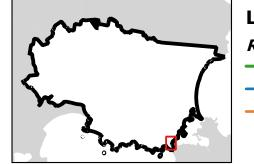






Sorell Council -Maintained Roads 13 of 13 - Dunalley





### Legend

*Roads* — Dept. State Growth — Council - Sealed

- Council - Unsealed

## Other

Municipality Boundary

